5th Street Complete Street Pilot Project

WELCOME

The City is enhancing 5th Street between Fitzgerald Avenue and Menzies Avenue. We want your thoughts on the potential design of this street.

Please participate in the activities and fill out the survey.

Your input will be used to develop street design options that will be considered by Council and the public.





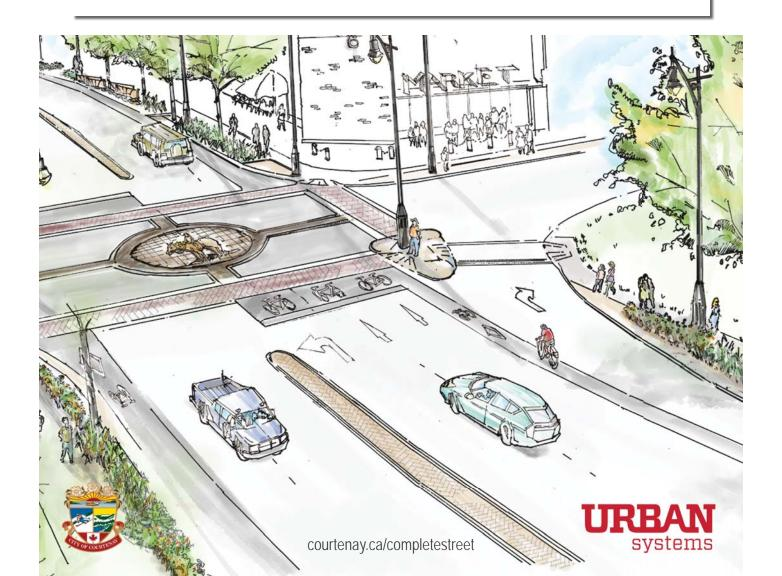


courtenay.ca/completestreet

Complete Streets are streets designed for all ages, abilities, and modes of travel. This approach considers all street users - pedestrians, cyclists, transit users, commercial vehicles and motorists - in the design of a safe and comfortable street. It also considers the surrounding context and land use.

Each Complete Street is unique with design based on community priorities and interests.

Designing and building Complete Streets contributes to strong, livable and vibrant communities.



5th Street





530m

Commercial and Single Family Residential Land Use



Gateway to downtown







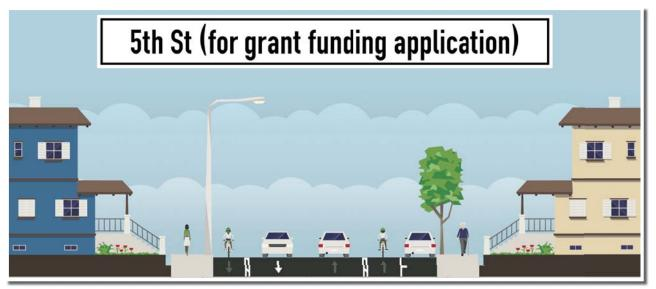
Gas Tax Grant Funding

The City of Courtenay has received \$3.25 million from the federal Gas Tax Fund, Strategic Priorities category.

PROJECT GOALS

Once re-designed and built, the 5th Street Complete Streets project will:

- Create a street that is safer and more comfortable to bike and walk on;
 - Encourage residents to walk and bike, instead of driving, thus shifting transportation mode share;
 - Encourage more children to walk and bike to nearby Puntledge Park School;
- Connect to Fitzgerald Ave, an important north-south cycling connection;
 - Manage storm water on-site; and,
 - Support local economic development opportunities in downtown Courtenay.







courtenay.ca/completestreet

Opportunities and Constraints

The rehabilitation of 5th Street present many opportunities and constraints with the redesign of this gateway to downtown. These opportunities and constraints include:

OPPORTUNITIES

Grant Funding Asset Management Road Width Transportation Connections Landscaping Stormwater Management

CONSTRAINTS

Overall Funding Utility Poles Right of Way Driveways/Existing Fences Truck Route Parking/Bus stops

courtenay.ca/completestreet



Do you...

Place stickers on all that apply.

Live near 5th Street

🚴 Travel through the Street

Nork near 5th Street

t Shop near 5th Street



Xisit near 5th Street





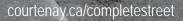
What would you like to see on this street?

Use the pieces provided to fit in what you want to see on this street, including:



→ Travel lanes:





Thank you!


Thank you for visiting the 5th Street Complete Street Open House.

Ast.

Please fill out a survey here or on-line at Courtenay.ca/completestreet

More questions? Contact engineering@courtenay.ca

A summary of consultation and conceptual street design options will be presented to Council in the future.



Please rank the following street components in order of your priority for enhancement in this project.

Place your stickers with '1' for most important priority through to '7' for least important priority.













